ENGINEERING

2014 NATIONAL ELECTRIC CODE 2015 INTERNATIONAL BUILDING CODE, NEW JERSEY EDITION TIA/EIA-222-G AMERICAN WELDING SOCIETY D1.1

GENERAL NOTES

THE FACILITY IS UNMANNED AND NOT FOR HUMAN HABITATION. A TECHNICIAN WILL VISIT THE SITE AS REQUIRED FOR ROUTINE MAINTENANCE. THE PROJECT WILL NOT RESULT IN ANY SIGNIFICANT DISTURBANCE OR EFFECT ON DRAINAGE; NO SANITARY SEVER SERVICE, POTABLE WATER, OR TRASH DISPOSAL IS REQUIRED AND NO COMMERCIAL SIGNAGE IS PROPOSED.

PROJECT DESCRIPTION

THE PROPOSAL IS FOR THE CONSTRUCTION OF AN UNMANNED TELECOMMUNICATIONS FACILITY CONSISTING OF NINE (9) PROPOSED ANTENNAS INSTALLED ON A TEMPORARY TOWER AT A CENTERLINE HEIGHT OF $95'\pm$ AGL, TEMPORARY EQUIPMENT CABINETS AND ALL ASSOCIATED APPURTENANCES ON A BALLAST FRAME INSTALLED AT THE BASE OF THE TOWER.

SITE INFORMATION

ADDRESS:	PSE&G STEEL TOWER #12/4 ROSELAND-LAMBERTVILLE RIGHT-OF-WAY LONG HILL ROAD LONG HILL TOWNSHIP MORRIS COUNTY, NEW JERSEY
COUNTY:	MORRIS
BLOCK/ LOT:	B 13908 L 15.01
PROPERTY OWNER/LESSOR:	PUBLIC SERVICE ELECTRIC AND GAS COMPANY (PSE&G) 80 PARK PLAZA NEWARK, NEW JERSEY 07102
TOWER INFORMATION:	VOLTAGE: 230 KV CIRCUIT #: U2221
LATITUDE (NAD 83):	N 40.686316°
LONGITUDE (NAD 83):	W 74.466747°
CURRENT USE:	PUBLIC UTILITY WITH WIRELESS COMMUNICAT ATTACHMENT
PROPOSED USE:	PUBLIC UTILITY WITH WIRELESS COMMUNICAT ATTACHMENT
JURISDICTION:	LONG HILL TOWNSHIP
ZONE:	C (CONSERVATION ZONE)
APPLICANT:	T-MOBILE NORTHEAST LLC 4 SYLVAN WAY PARSIPPANY, NJ 07054

PROJECT CONTACTS

I		NAME:	COMPANY:	PHONE #:
	A/E:	ALEC NORRIS	MASER CONSULTING P.A.	856-797-0412
I	RF:	-	T-MOBILE	-
I	CONSTRUCTION:	MARC WALDEN		862-268-3394
I	SAC MANAGER:	TIM KRONK		973-539-6110
I	PSE&G CONTACT:	ANTHONY F. SUPPA, JR.	PSE&G	973.430.7560

RF DATA NOTE

CONTRACTOR SHALL OBTAIN LATEST RF DATA SHEET AND CONFIRM SAME WITH T-MOBILE CONSTRUCTION MANAGER PRIOR TO START OF CONSTRUCTION.
I I "x17" DRAWINGS WILL NOT BE TO SCALE. SCALES ARE INDICATED BASED ON FULL SIZE PLOT.
CONTACT INFORMATION

ALEC S. NORRIS

(856) 797-0412 EXT. 4145

ENGINEER: MASER CONSULTING P.A. 2000 MIDLANTIC DRIVE, SUITE 100 MT. LAUREL, NJ 08054

CONTACT:

PHONE

T-MOBILE NORTHEAST LLC

TEMPORARY SITE NJCLT56 PRELIMINARY AND FINAL MAJOR SITE PLAN PROPOSED TEMPORARY EQUIPMENT AND TOWER AT AN EXISTING TRANSMISSION TOWER

PUBLIC SERVICE ELECTRIC AND GAS COMPANY (PSE&G) TEMPORARY TOWER WITH BALLAST FRAME AT PSE&G STEEL TOWER #12/4 ROSELAND-LAMBERTVILLE RIGHT-OF-WAY VOLTAGE 230 KV - CIRCUIT #: U2221 LONG HILL ROAD, LONG HILL TOWNSHIP MORRIS COUNTY, NEW JERSEY

LOCAL MAP

SITE LOCATION

AERIAL MAP

SITE LOCAT

ROAD. TURN RIGHT ONTO GILLETTE ROAD. TAKE A SHARP LEFT ONTO LONG HILL ROAD. THE DESTINATION WILL BE ON THE LEFT





 Image: Control of the set of the se

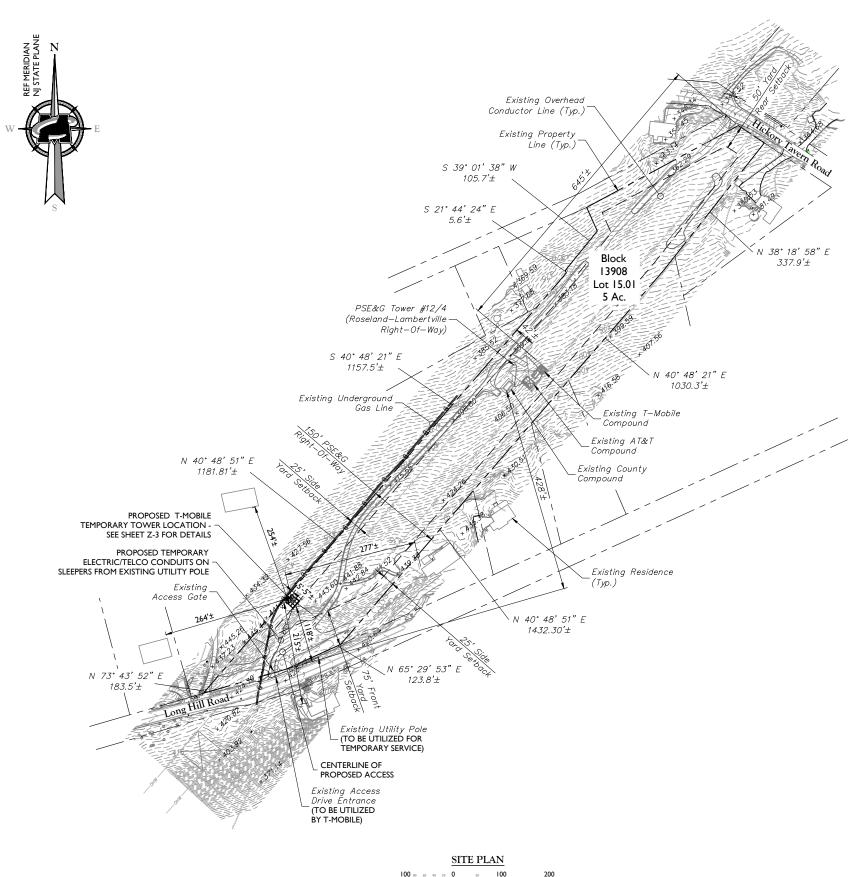
Know what's below. Call before you dig.

WHERSHIP OF DOCUMENTS: IS UNLAWFUL FOR ANY PERSON TO AMEND ANY ASPECT OF THESE DRAWINGS UNLESS THEY HAVE THE APPROVAL OF THE LICENSED PROFESSIONAL IN WRITING

	Cognight C 2000 Neuroscience of the gards with consider the state of the gards with consider the state of the gards with consider the state of the gards with the constate of the the constate of the gards with the gards with the gards with the constate of the gards with the gards with the constate of the the constate of the gards with the gards with the constate of the the consta
CWH X PSE&G - 06-09-2020	P - Mobile- T-MOBILE NORTHEAST LLC 4 SYLVAN WAY PARSIPPANY, NJ 07054 TEL: (973) 397-4800 FAX: (973) 292-8893
	email: solutions@maserconsulting.com
NDORSEMENTS	
HIS SITE PLAN / SUBDIVISION APPLICATION WITH THE PLANNING STMENT OF THE TOWNSHIP OF LONG HILL: Owner Signature Date Address	DEPT. DATE APP'D REVISIONS RFE
Scale:	AS SHOWN 19901023A
VE PREPARED THIS SITE PLAN / SUBDIVISION AND THAT ALL ARE CORRECT. permit: DJ / ZONING BOARD OF ADJUSTMENT OF THE TOWNSHIP OF LONG HILL: Date: Date: Date: HE TOWNSHIP ENGINEER, I HEREBY CERTIFY THAT ALL REQUIRED ALLED OR THAT A FERFORMANCE GUARANTY HAS BEEN POSTED IN BLE CODES AND ORDINANCES: Date: UED: Date:	
RAWING INDEX	PROSESSONA ENCOMER HERVSENDINGEORGEOLINGEO
	IT IS A VIOLATION OF LAW FOR ANY PERSON, UNLESS THEY ARE ACTING UNDER THE DIRECTION OF THE
IERAL NOTES	RESPONSIBLE LICENSED PROFFESIONAL ENGINEER, TO ALTER THIS DOCUMENT.
Y OWNER LIST AND ELEVATION VIEW	TEMPORARY SITE NJCLT56
TION PLAN AND DETAILS T SCALE DRAWINGS PLANS & EXISTING DIMENSIONS & CONDITIONS ON TELY NOTIFY THE ENGINEER IN WRITING OF ANY ING WITH THE WORK OR BE RESPONSIBLE FOR SAME	AT PSE&G STEEL TOWER #12/4 ROSELAND-LAMBERTVILLE RIGHT-OF-WAY BLOCK 13908, LOT 15.01 LONG HILL ROAD LONG HILL ROAD LONG HILL TOWNSHIP MORRIS COUNTY NEW JERSEY
COPYRIGHT 2020, MASER CONSULTING P.A. ALL RIGHTS RESERVED THIS DRAWING AND ALL THE INFORMATION CONTAINED HEREIN IS AUTHORIZED FOR USE ONLY BY THE PARTY FOR WHOM THE WORK WAS CONTRACTED OR TO WHOM IT IS CERTIFIED. THIS DRAWING MAY NOT BE COPIED, REUSED.	
ALLORG DISCLOSED, DISTRIBUTED OR RELIED UPON FOR ANY OTHER PURPOSE WITHOUT THE EXPRESS WRITTEN CONSENT OF MASER CONSULTING, P.A	T-I

GENERAL NOTES

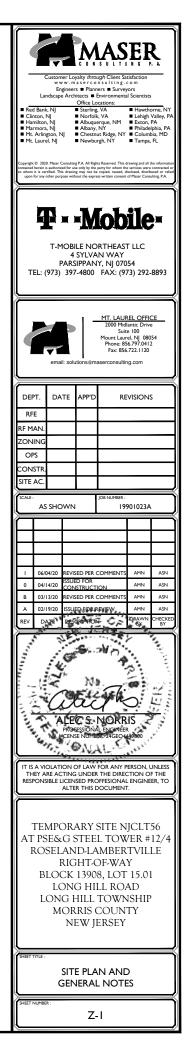
- I. SITE AND BOUNDARY INFORMATION WAS OBTAINED FROM THE
 - LIMITED FIELD OBSERVATIONS PERFORMED BY MASER CONSULTING P.A. ON 03/20/19. Α.
 - SOIL EROSION AND SEDIMENT CONTROL PLAN FOR RPV (SEGMENT I), DWG. NO. TO-737087, PROVIDED BY PSE&G DATED 06/13/19. В.
 - C. EXISTING CONDITIONS PLAN BY MASER CONSULTING DATED 11/01/19
- 2. THIS PLAN WAS PREPARED WITHOUT THE BENEFIT OF A TITLE REPORT AND IS SUBJECT TO ALL EASEMENTS AND RESTRICTIONS OF RECORD.
- 3. THE PROPOSED FACILITY IS UNMANNED AND IS NOT FOR HUMAN HABITATION. (NO HANDICAP ACCESS IS REQUIRED)
- 4. NO NOISE, SMOKE, DUST, VAPORS OR ODOR WILL RESULT FROM THIS PROPOSAL
- 5. NO EXTERIOR SIGNS ARE PROPOSED.
- 6. TOTAL AREA OF DISTURBANCE UNDER THIS PROPOSAL IS 900± S.F.; THEREFORE A SOIL EROSION AND SEDIMENT CONTROL PLAN WILL NOT BE PREPARED.
- 7. THE PROPOSED FACILITY WILL CREATE A DE MINIMUS INCREASE IN STORM WATER RUNOFF, THEREFORE, NO ALTERATIONS TO DRAINAGE STRUCTURES ARE PROPOSED.
- 8. ALL CONSTRUCTION FOR SITE IMPROVEMENTS SHALL CONFORM TO APPLICABLE SPECIFICATIONS, STANDARDS, AND REQUIREMENTS OF THE GOVERNMENTAL OR UTILITY AUTHORITIES HAVING IURISDICTION.
- 9. IF NECESSARY, RUBBISH, STUMPS, DEBRIS, STICKS, STONES AND OTHER REFUSE SHALL BE REMOVED FROM THE SITE AND DISPOSED OF LEGALLY.
- 10. EROSION CONTROL MEASURES SHALL BE IN CONFORMANCE WITH THE LOCAL GUIDELINES FOR EROSION AND SEDIMENT CONTROL.
- 11. CONTRACTOR SHALL CONTACT THE NEW JERSEY ONE CALL SYSTEM PRIOR TO CONSTRUCTION @ 1-800-272-1000.
- 12. ALL CONSTRUCTION AND DESIGN FOR THE PROPOSED ANTENNA MOUNTS SHALL CONFORM IN ACCORDANCE WITH THE CURRENT STRUCTURAL STANDARDS FOR STEEL ANTENNA TOWERS AND ANTENNA SUPPORTING STRUCTURES (TIA-222-G) REVISED, JANUARY 2009.
- 13. POWER TO THE FACILITY IS MONITORED BY A SEPARATE METER.
- 14. SUBCONTRACTOR SHALL LOCATE ALL UTILITIES PRIOR TO ANY PROPOSED EXCAVATION
- 15. SUBCONTRACTOR SHALL BE RESPONSIBLE FOR OBTAINING ALL PERMITS & INSPECTIONS REQUIRED FOR CONSTRUCTION.
- 16. SUBCONTRACTOR SHALL DETERMINE EXACT ROUTE OF ANY UNDERGROUND CONDUIT, IF REQUIRED.
- 17. A DRIVEWAY PERMIT IS NOT REQUIRED FOR THIS APPLICATION.
- 18. THIS PROJECT WILL NOT REQUIRE STREETS OR PROPERTY TO BE DEDICATED FOR PUBLIC USE.
- 19. THIS PROJECT WILL NOT REQUIRE PERMANENT MONUMENTS.
- 20. ACCORDING TO THE FEMA FLOOD INSURANCE RATE MAP OF TOWNSHIP OF LONG HILL, NJ MAP NUMBER 3403560005B DATED 09/21/2001 THE SITE IS DESIGNATED WITHIN ZONE X, AREAS OF MINIMAL FLOODING.
- 21. BASED ON A REVIEW OF AVAILABLE WETLANDS RESOURCES (NIDEP IMAP. T-MOBILE COMPOUND LOCATION.
- 22. THE OWNER, OR HIS REPRESENTATIVE, IS TO DESIGNATE AN INDIVIDUAL RESPONSIBLE FOR CONSTRUCTION SITE SAFETY DURING THE COURSE OF SITE IMPROVEMENTS PURSUANT TO N.J.A.C. 5:23-2.21 (E) OF THE N.J. UNIFORM CONSTRUCTION CODE AND CFR 1926.32 (F) (OSHA COMPETENT PERSON)
- 23. WHEN FACILITY AND STRUCTURES ARE NO LONGER IN USE FOR WIRELESS TELECOMMUNICATIONS PURPOSES FOR A PERIOD GREATER THAN SIX (6) MONTHS, THE TOWER AND FACILITY COMPONENTS NO LONGER IN USE SHALL BE REMOVED WITHIN 90 DAYS OF THE END OF SUCH SIX-MONTH PERIOD
- 24. OUTDOOR STORAGE AND SOLID WASTE CONTAINERS ARE NOT PROPOSED.
- 25. THE CONTRACTOR SHALL BE RESPONSIBLE FOR REPAIRING ANY DAMAGE CAUSED DURING CONSTRUCTION OPERATION.
- 26. THE UNMANNED FACILITY SHALL BE VISITED ON THE AVERAGE OF ONCE A MONTH FOR MAINTENANCE, AND THEREFORE WILL POSE MINIMAL IMPACT TO OFF-SITE TRAFFIC.
- 27. THE CONTRACTOR SHALL REMOVE ALL TRASH AND DEBRIS FROM THE SITE ON A DAILY BASIS.
- 28. NO LANDSCAPING IS PROPOSED AT THIS SITE.
- 29. LOCATION BASED SYSTEM (E-911 EQUIPMENT) TO BE INSTALLED NOT DEPICTED
- 30. NO GENERATOR IS PROPOSED FOR THIS APPLICATION.
- 31. ALL TOWER COMPONENTS WILL BE GALVANIZED STEEL

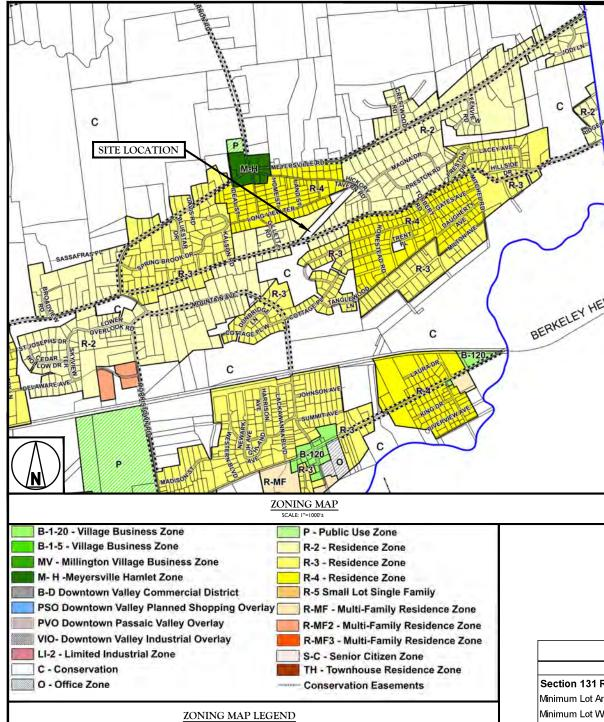


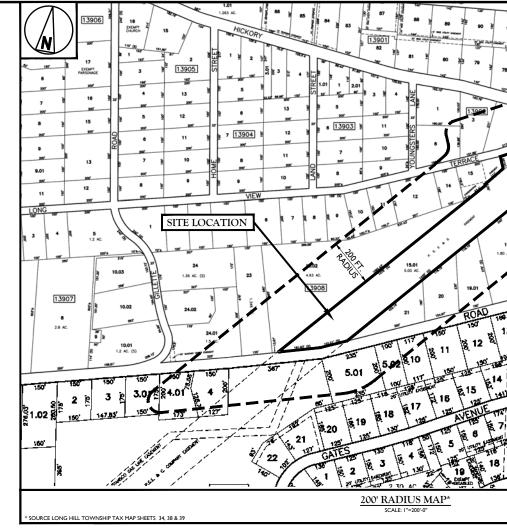
SCALE : 1" = 100

LEGEND

LIGHT LINE WORK INDICATES EXISTING OBJECTS HEAVY LINE WORK INDICATED PROPOSED OBJECTS







BERKELEY HE BERKELEY HE 30 0 13907 0 13907 0 13907 100 100 100 100 100 100 100 100 100 1	Image: Constraint of the second sec	300 300 300 300 300 300 300 300		н Эсск	<image/> <image/> <form></form>
	REQUIREME	NTS FOR THE C: CONSER	VATION ZONE		
DESCRIPTION	REQUIRED	EXISTING	PROPOSED	REMARKS	- No Lack
Section 131 Requirements: Minimum Lot Area: Minimum Lot Width: Minimum Floor Area: Maximum Height of Building: Minimum Yards: Front Yard Setback:	3 Acres 250 ft. 1,500 sq. ft. 2-1/2 stories/ 35 ft. 75 ft.	5 Acres 150 ft. $220\pm$ sq. ft. $123\pm$ ft. (Existing Tower #12/4) $428\pm$ ft. (To Existing County Shelter)	No Change No Change No Change 100± ft. (Temporary Tower) 118± ft. (To Proposed Ballast Frame)	Conforming Existing Non-Conforming Existing Non-Conforming Non-Conforming; Variance Requested Conforming	ALECS: NORRIS PROESSIONAL ENGINEER HEENSE NOMBER 2/GEOLIDOO TT IS A VIOLATION OF LAW FOR ANY PERSON, UNLESS THEY ARE ACTING UNDER THE DIRECTION OF THE RESPONSIBLE LICENSED FOR FESIONAL BUGINEER. TO ALTER THIS DOCUMENT.
Side Yard Setback:	25 ft.	42± ft. (To Existing Tower #12/4)	5.4± ft. (To Proposed Ballast Frame)	Non-Conforming; Variance Requested	TEMPORARY SITE NJCLT56 AT PSE&G STEEL TOWER #12/4 ROSELAND-LAMBERTVILLE
Rear Yard Setback:	50 ft.	645± ft.	1,350± ft. (To Bronosod Ballost From)	Conforming	RIGHT-OF-WAY BLOCK 13908, LOT 15.01
Lot Coverage:	15%	(To Existing Tower #12/4) 8%±	(To Proposed Ballast Frame) 8%±	Conforming	LONG HILL ROAD
Lot Coverage:	15%	8%±	8%±	Conforming	LONG HILL ROAD LONG HILL TOWNSHIP MORRIS COUNTY NEW JERSEY SHEET THTLE: ZONING INFORMATION

SWELTWP. OF 10
E Frank
ABSEL WO

TOWNSHIP OF LONG HILL

pese d

	MORNIS COUNTY GILLETTE, HOMESTEAD PARK, MEYERSVILLE, MILLINGTON, STIRLING	
REQUEST	FOR CERTIFIED LIST OF PROPERTY OWNERS	

Planning Board	Public Hearing List #2 \$20
Zoning Board of Adjustment	Date Requested: 2000
List of property owners served within 200' of Block	13908 Lot(s) 15.01
Owner: PSE A G-	Applicant Pice, Meese, Shuman & DArminio
Address:	Address 50 TICE BILD SUICE BSC
	WOOD LAKE, NJ OF LOFF
The certified list of required names and addresses shall be This form shall clearly indicate the type of service (i.e. per	obtained from the Tax Assessor rsonal service or certified mail service).
-IN ADDITION TO THE NAMES ON THE ATTACL	ITA LIST THASE CHECKED OFF BELOW MUST BE
SERVED NOTICE.	International Contraction of the second seco
Property owners within 200 of the town of	must be notified.
[Property borders the Passaic River property owner	s within 200' in must be notified
Date Requested:::::::::::::::::::::::::::::::::::	
Chapter 245, Session Laws of 1991 states that the pu utilities in the Township of Long Hill:	ublic-utilities of a municipality should be notified. The public
Corporate Properties Manager	100 Randolph Road
Type of Service:	Mail Service [] Personal Service
	Cartering Rateria

TOWNSHIP OFFICES - 915 VALLEY ROAD, GILLETTE, NJ,07933 908;647:8000 / www.longhilini.cov

			OWNER & ADD	RESS	R E P O R T		32	
LONG	HILL 200	LIST	BLOCK 13908 LOT 15.01			02/12/20 Page 1		
BLOCK	LOT QUAL	CLA 15C	TOWNSHIP OF LONG HILL 915 VALLEY RD	07933	PROPERTY LOCATION	Add L Lots		
13402	5.01	2	HANDRINOS, LEWIS/SUZANNE 549 LONG HILL RD GILLETTE, NJ	07933	549 LONG HILL BD]	
13402	5.02	2	SWARD DUANE R 535 CONG HILL RD LONG HILL NJ	07933	535-LONG HILL RD			
13402	10	2	PASLAWSKY, JRENE 527 LONG HILL RD GILLETTE, NJ	07933	527-LONG HILL RD		2	
13402	⊐ 1 <u>1</u>	2	WEISMANTEL JEANNETTE R 515 LONG HILL RD GILLETTE, NJ	07933	STSTLONG HILL RD		_	
13801	4.02	2	MALDONADO, JAMES JOSEPH/0 467 MEYERSVILLE RD GILLETTE, NJ	07933	467 WEYERSYILLE RD			
13801	76	2	BONCHICK LUCAS AVHEATHEN	07933	140 MAGNA-DR			
13901	77	2	GETERS, GARY/MULLEN, JOD 82 HICKORY TAVERN RD GILLETTE, NJ	9 07933	62 HICKORY TAYERN RD		٦	
13902	3	2	WEBBE, CHRISTOPHER GORDO 99 HICKOBY TAVERN RD GILLETTE NJ	07933	199] Hickory⊐ Táverni Ro		-	
13902	⊏ő	2	ET LUIS G 27 YOUNGSTERS LN GILLETTE, NJ	07933	27 YOUNGSTERS IN]	
13902	9	2	KARL. DONALD7MOODY, SHAR 83 HICKORY TAVERN RD GILLETTE, NJ	07933	83 HICKORY TAVERN RD		-	
13902	10	2	CRIGHTON, STEPHEN A & CA 75 HICKORY-TAVERN RD GILLETTE, NJ	07933	75 BICKORY TAVERN RD			
13902	10.01	8	PSE&G7. SERVOCE CORP 80 PARK PLAZA T6B 6TH FLI NEWARK, NJ	R 07102	HICKORY TAYERN RD			
13908	9	2	ABRAMS: JEFFREY M. & DON 93 LONGVIEW TER GILLETTE, NJ	NA M. 07933	193 LONGY NEW TER			βį.
13908	10	2	HERRMANN, EDGAR & MARY 83 LONGV EW TER GILLETTE, NJ	07933	83 LONGY EW TER			
13906	11	2	MENDES, MANUEL AND CRUZ; 75 LONG-VIEW TER GILLETTE; NJ	LIDIA COME	75 LONGV (EW) TER			
13908	12	2	CIRCELLI, LINDA & DIANE 63 LONGVIEW TER GILLETTE, NJ	07933	63 LONGV LEW TER			
13908	14	2	MC LEOD TRACY D/LAURIE 49 LONGVIEW TER GILLETTE: NJ	A 07933	49 LONGVIEW TER			
13908	15	3 (1)	PCJ_ASSOCIATES, LLC 79_BERNAROS_AVE BERNARDSVILLE, NJ	07924	45 LONGY (EW -TER)			

	BLOCK	LOT QUAL	CLA	PROPERTY OWNER	PROPERTY-LOCATION	Add Lots
	13908	16	2	EKERT THOMAS M/CHRISTINE 45 HICKORY TAVERN RD GILLETTE, NJ 07933	45_HICKORY TAVERN RD	States from the states of the party of
	13908	17	2	RAFALKO, JOSEPH & ARLENE 33 HICKORY TAVERN RD GILLETTE, NJ 07933	33 HICKORY TAVERN RD	
	13908	18.03	2	CHEN YITAN & XU, WEI 486 LONG HILLIRD GILLETTE, NJ 07933	486 LONG HILL BD	
-	13908	18-04	2	RILEY EVAN 470 LONG HILL RD GILLETTE, NJ 07933	479 LONG HILL RD	
	13908	19	2	EASTLAWRENCE:R/PHYLLIS:R 498_LONG-HILL_RD GILLETTE_NJ 07933	498 LONG HILL RD	
	13908	19:01	2	SATARY REAL ESTATE INVESTMENTS 2 WINDING HILL OR W HACKETTSTOWN NJ 07840		
	13908	19-02	2	KOUTSOGIANNISI SPIRO/TERESA P.O. BOX 348 MILLINGTON NJ 07946	566; LONG-H1 L1 -RD	
	13908	20	2	VARRONE, ROSEMARY S18,LONG HILL RD GILLETTE, NJ 07933	STR LONG HILL RD	
]	13908	21	2	BUNDONIS, REID, M/JOANNE 528, LONG HILL RD GILLETTE, NJ 07933	\$28 LONG HILL RD	
	13908	23	2	OTTOL GEORGE S82 LONG HILL RD GILLETTE, NJ 07933	582 LONG HILL RD	
2	13908	24.01	2	NIELSEN, STEN L'& HARTINI S 127 GILLETTE RD GILLETTE, NJ 07933	127_GILLETTE RD	

200 LIST BLOCK 13908 LOT 15.01

··. /

LONG HILL

OWNERSHIP OF DOCUMENTS: IT IS UNLAWFUL FOR ANY PERSON TO AMEND ANY ASPECT OF THESE DRAWINGS UNLESS THEY HAVE THE APPROVAL OF THE LICENSED PROFESSIONAL IN WRITING.

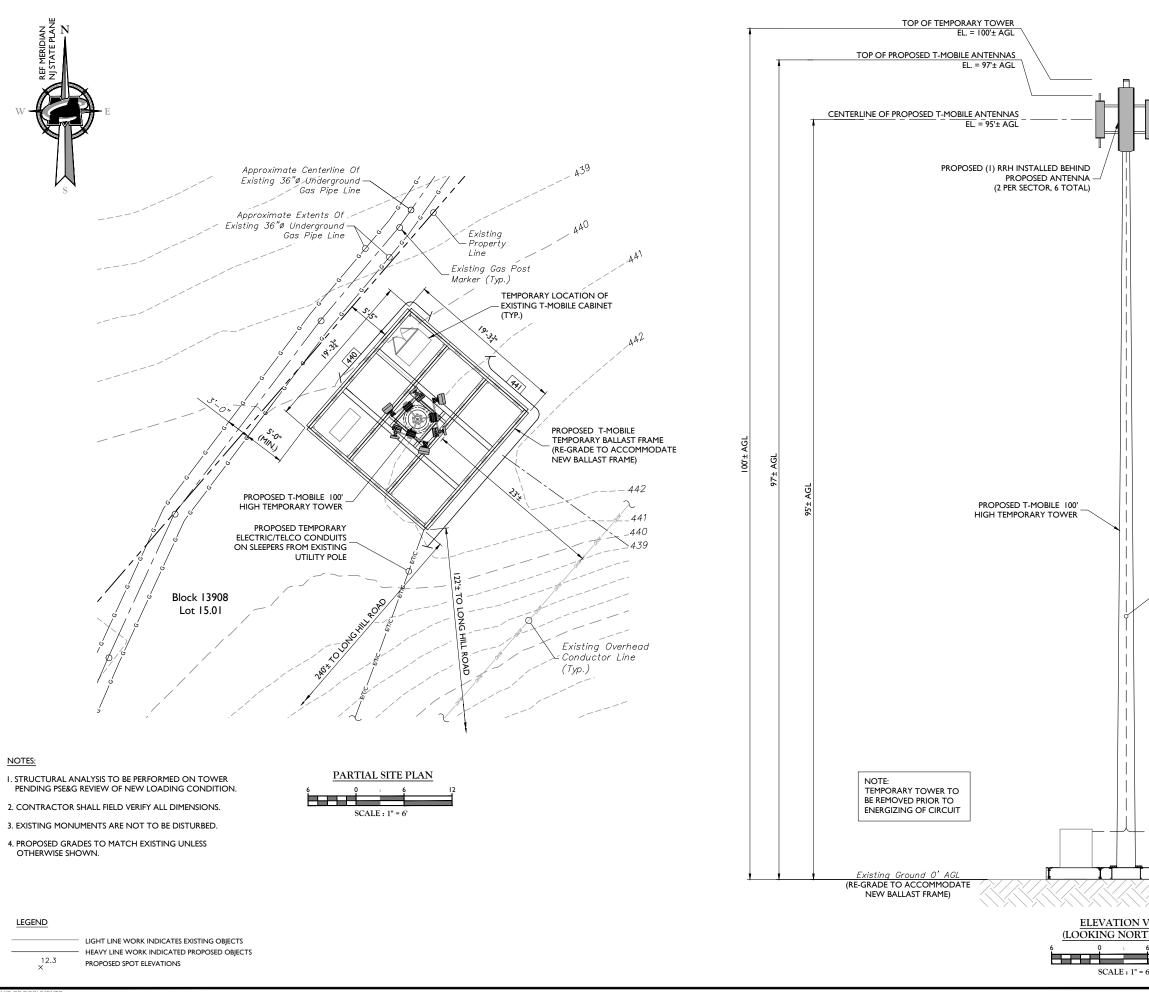
......

OWNER & ADDRESS REPORT

02/12/20 Page 2

MASER Customer Loyalty through Client Satisfacti Customer Loyalty *tirtougn* Cinent Satisfactoring www.maserconsulting.com Engineers ■ Planners ■ Surveyors Landscape Architects ■ Environmental Scientists Arcnitects = Environmenta Jcentosis Office Locations: Sterling, VA = Hawthorne, NY Norfolk, VA = Lehigh Valley, P/ Albuquerque, NM = Exton, PA = Albany, NY = Philadelphia, PA Chestnut: Ridge, NY = Columbia, MD = Newburgh, NY = Tampa, FL Red Bank, NJ Clinton, NJ Hamilton, NJ Marmora, NJ Mt. Arlington, Mt. Laurel, NJ camed herein is authorized for use only by the party for whom the services whom it is certified. This drawing may not be copied, reused, disclosed, di upon for any other purpose without the common services. T - Mobile-T-MOBILE NORTHEAST LLC 4 SYLVAN WAY PARSIPPANY, NJ 07054 TEL: (973) 397-4800 FAX: (973) 292-8893 MT. LAUREL OFFICE 2000 Midlantic Drive Suite 100 Mount Laurel, NJ 08054 Phone: 856.797.0412 Fax: 856.722.1120 ulting.con DATE REVISIONS DEPT. APP'D RFE RF MAN. ZONING OPS CONSTR. SITE AC. AS SHOWN 19901023A I 06/04/20 REVISED PER COMMENTS AMN ASN
 0
 04/14/20
 REVISED FOR CONSTRUCTION
 AMN
 ASN

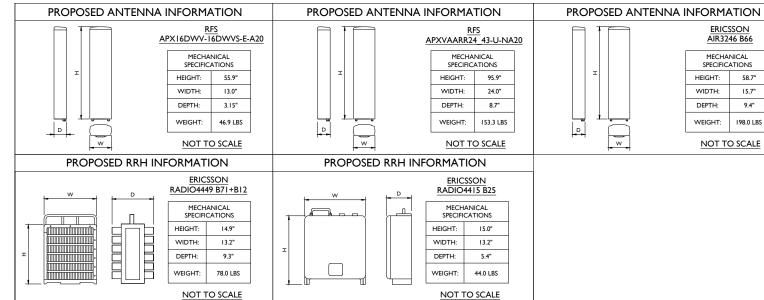
 B
 03/13/20
 REVISED PER COMMENTS
 AMN
 ASN
 A 02/19/20 ISSUED FOR REVIEW, AMIN ASN REV DATE RESONATION CHECKED BY NEW G.S. 1 ÷ No. ALEC S. NORRIS N. HCEN SAL ONAL C IT IS A VIOLATION OF LAW FOR ANY PERSON, UNLESS THEY ARE ACTING UNDER THE DIRECTION OF THE RESPONSIBLE LICENSED PROFFESIONAL ENGINEER, TO ALTER THIS DOCUMENT. TEMPORARY SITE NJCLT56 AT PSE&G STEEL TOWER #12/4 ROSELAND-LAMBERTVILLE RIGHT-OF-WAY BLOCK 13908, LOT 15.01 LONG HILL ROAD LONG HILL TOWNSHIP MORRIS COUNTY NEW JERSEY 200 FOOT PROPERTY OWNER LIST Z-2A

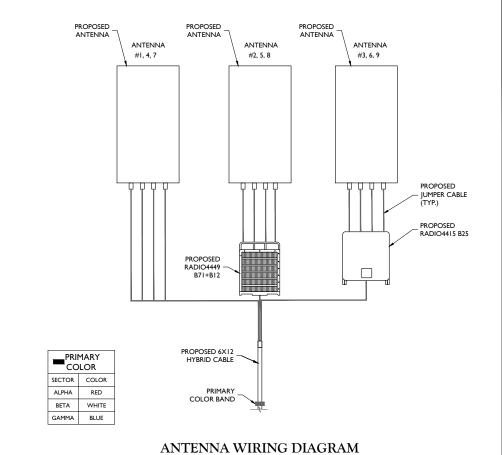


OWNERSHIP OF DOCUMENTS: IT IS UNLAWFUL FOR ANY PERSON TO AMEND ANY ASPECT OF THESE DRAWINGS UNLESS THEY HAVE THE APPROVAL OF THE LICENSED PROFESSIONAL IN WRITING.

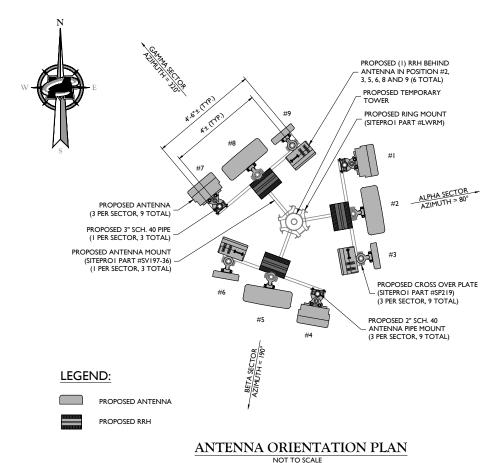
PROPOSED T-MOBILE ANTENNA (3 PER SECTOR, 9 TOTAL)	Construction of the system writen construction of the system system consthe system system construction of the system system construction
	T -MOBILE NORTHEAST LLC 4 SYLVAN WAY PARSIPPANY, NJ 07054 TEL: (973) 397-4800 FAX: (973) 292-8893
	MT. LAUREL OFFICE 2000 Midlantic Drive 2000 Midlantic Drive 2000 Midlantic Drive Mount Lairel, NJ 00054 Phone: 85,979 (A12) Fax: 856,722,1120 email: solutions@maserconsulting.com DEPT. DATE APPD REVISIONS
	RFE RFMAN. ZONING CONSTR. SITE AC. SITE AC.
	SCALE: JOB NUMBER: AS SHOWN 19901023A
PROPOSED T-MOBILE (3) 6X12 HYBRID CABLES ROUTED TO ANTENNAS BANDED TO OUTSIDE OF POLE	A 02/19/20 ISSUED FOR REVIEW, AMM ASN REV DATE DESCRIMINON REVIEW, AMM CHECKED BY ALEC S: NORRIS PROFESSIONAL ENGINEER No. HECKER NOMERCE 2/GEOLUPPOD
	IT IS A VIOLATION OF LAW FOR ANY PERSON, UNLESS THEY ARE ACTING UNDER THE DIRECTION OF THE RESPONSIBLE LICENED PROFFESIONAL ENGINEER, TO ALTER THIS DOCUMENT.
TEMPORARY LOCATION OF EXISTING T-MOBILE CABINETS PROPOSED T-MOBILE TEMPORARY BALLAST FRAME	TEMPORARY SITE NJCLT56 AT PSE&G STEEL TOWER #12/4 ROSELAND-LAMBERTVILLE RIGHT-OF-WAY BLOCK 13908, LOT 15.01 LONG HILL ROAD LONG HILL TOWNSHIP MORRIS COUNTY NEW JERSEY
VIEW (HWEST) 6 12	PARTIAL SITE PLAN AND ELEVATION VIEW
6'	Z-3

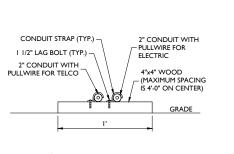
							ANTE	ENNA SO	CHEDULE	3						
				ANTENNA					ANTLANA	ANT. CL.	REMOTE RADIO/IMA	100W	N 111.1	IRA	MSMISSION C	ABLI:
SEC	TOR	PROPOSED AN IENNA	TECHNOLOGY	STATUS	1112GHT (in)	WIDTH (in)	DEPTH and	WEIGHT (Ibs)	AZIMUTH (PLG.)	ELEV. ft.:	CONFIGURATION	MECEL.	EURO, M	QUANILIY	IYPL	\$1A105
	I	ERICSSON AIRJ246 B68	LTE	PROPOSED	59.10	15.70	9.40	IBD.CO	BO.	95.		o	ระบระว			
Alcha	2	RFS APXYAARR24 43-U-NA2D	LTE	PROPOSED	95.90	24.00	8.70	(53.30	80°	95'	RADIO4449 B71+B12	0	2/2/2/2	I	6X12 HYBRID	PROPOSED
	3	RFS APX I&DWY-I&DWYS-E-A20	LTE	PROPOSED	\$5.90	13.00	3.20	46.90	80°	95'	RADIO4415 B25	0	2/2		-	-
	4	ERICSSON AIR3246 B44	LTE	PROPOSED	58. 0	15.70	9.40	180.00	190°	95.	-	o	2/2/2/2		-	-
Itera	5	RF5 APXYAARR24 43-U-NA2D	LTE	PROPOSED	95.90	24.00	6.70	153.30	190°	95.	RADIO4449 B71+B12	o	2/2/2/2	I	6X 2 HYBRID	PROPOSED
	٨	RFS APX16DWV-16DWV5-E-A20	LTE	PROPOSED	\$5.90	13.00	3.20	46.90	190°	95.	RADIO4415 B25	0	2/2			
	7	ERICSSON AJR3246 B68	LTE	PROPOSED	58. I O	15.70	9.40	180.00	320°	95.	-	٥	2/2/2/2			-
emmei)	8	RFS APXYAARR74 47-U-NA20	LTE	PROPOSED	\$ 5.90	24.00	8.70	153.30	320°	95.	RADIO4449 871+812	٥	2/2/2/2	ī	6X12 HYBRID	PROPOSEO
	ů	RFS APX16DWV-16DWV5-E-A20	LTE	PROPOSED	\$\$.90	13.00	3.20	46.90	320°	95.	RADIO4415 625	0	2/2		-	-



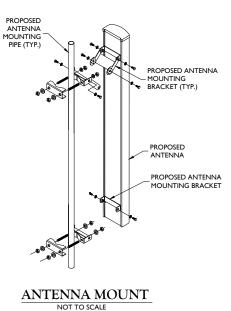


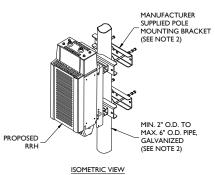
(TYP. EACH SECTOR)





CONDUIT SLEEPER DETAIL NOT TO SCALE





NOTES:

- MANUFACTURER SUPPLIES RRH, RRH POLE-MOUNTING BRACKET. SUBCONTRACTOR SHALL SUPPLY POLE/PIPE AND INSTALL ALL MOUNTING HARDWARE INCLUDING RRH POLE-MOUNTING BRACKET.
- FOR POLE DIAMETERS FROM 6" TO 15", MANUFACTURER CAN SUPPLY A PAIR OF POLE MOUNTING METAL BANDS WITH BOLTING WELDMENT. 2.
- 3. NO PAINTING OF THE RRH OR SOLAR SHIELD IS ALLOWED

RRH MOUNTING DETAIL NOT TO SCALE

TI SUNLAWFUL FOR ANY PERSON TO AMEND ANY ASPECT OF THESE DRAWINGS UNLESS THEY HAVE THE APPROVAL OF THE LICENSED PROFESSIONAL IN WRITING.

NOT TO SCALE

